

2022/23

Central Midlands League



John Aitken
Groundhoppers
2022/23

Symbols



Car



Railways



Local bus



Tram



Walking

Page 2 Black Dragon North Division Page 16 Black Dragon South Division

Black Dragon Division North

The is a feeder league to either Northern Counties East League Division One or United Counties Football League Division One with the top five able to apply for promotion if the meet the ground standard and wish to be promoted.

AFC Bentley

Ground - The Avenue Bentley Doncaster DN5 0PN

Telephone: 07771 672046

Founded: 2016

Driving to the Ground



Take the A1 to Junction 38 and at the slip road take a left ono the Great North Road and at the Bentley roundabout take the first exit ono the A19 and at the mini roundabout take the second exit for Barby Dun then take the third left at Buildbase into the Avenue and the ground is on the right with the cricket ground on the left.







Train to **Bentley Railway Station** then walk up the Station Terrace to Church Street then take a left and then first right and walk up to Bentley Fish Bar in front of you then take a right then first left at the roundabout into Arskey Lane and then fourth left into The Avenue and follow it left and the ground is on the right about two hundred yards on the right across from the cricket ground.

Admissioi

£4.00

AFC Phoenix

Ground - Phoenix Sports and Social Ground, Pavilion Lane Brinsworth, S60 5PA

Telephone: 07904 948213

Founded: 1917 (Phoenix Sports and Social FC)



Driving to the Ground



Take the M1 to junction 33 from the west take the third exit and from the west take the first exit onto the A631 and go straight on at the next roundabout and at the shell roundabout take the first exit and cross the railway bridge and the entrance to the ground will be on the right and park at the pavilion and the ground is on the left













10 minutes

Train to Meadowhall Interchange Station and from outside the station take the First in South Yorkshire X10 bus from Meadowhall Bus Station to Meadowhall Way and then cross the road and turn right and walk up to the bus stop and take the First in Yorkshire 208 bus to Bonet Lane walk back up to the Fairways Pub and turn right cross the road and the ground will be on the left and then take the road up to the ground which is on the left.

Bakewell Town

Ground - Recreation Ground Haddon Road Bakewell DE45 1AW

Telephone: 07738 256633

Founded: 1883



Driving to the Ground



Take the A619 to Bakewell at the Rutland arms roundabout take the first exit into Matlock Street which becomes Haddon Road and the ground is on the left after 200 yards









Train to Sheffield Railway Station and walk over to Pond Street and across from the Howards Pub take the TM Travel 218 bus to Stance D in Bakewell walk down the roundabout into Matlock Street which becomes Haddon Road and the ground is on the left after 200 yards

Admission

£4.00

Club Thorne Colliery

Ground - Welfare Ground Grange Road Moorends Thorne DN8 4NH

Telephone: 07803 098831

Founded: 1929



Driving to the Ground



Take the M18 to Junction 6 and from the north take the second exit and from the south take the fifth exit at the roundabout and at Sainsbury take a left into Kings Edward Road and take the second right into Grange Road after Moorends Social Club and at the cricket club park there and walk up the road to the ground which is on the right.

Public Transport & Walking





१ 2 minutes →



87 →



6 minutes

Take the train to **Thorne South Rail Station** and then walk up to the Victorian Pub and then turn right up South End and walk six mutes to Alison Street and at the bus stop take the **First in South Yorkshire 87 bus** and alight at North Gate Community Centre on Grange Road take

a right into Grange and the ground entrance is on the right, at the end of the road just past the cricket ground.

Admission

£4.00

Collingham

Ground - Station Road Collingham NG23 7RA

Telephone: Founded: 1887



Driving to the Ground



Take the A46 to Newark roundabout from the North take the third exit and from the south take the first exit onto the A1133 follow it till you get to the royal Oak pub turn right on Station road and the sign for the ground entrance is on the left after about 3000 yards.

Public Transport & Walking





→ 10 mins

Train to **Collingham Railway Station** then walk up to the main road then turn right and the entrance to the ground is 200 yards up the road on the right.

Admission

£4.00

Dinnington Town

Ground - Laughton Road Dinnington Yorkshire S25 2PP

Telephone: 07802 542335

Founded: 1908

Driving to the Ground



From the M1 Junction 31, then follow the A57 Worksop Road East for 1 mile. At first traffic lights, turn left onto B6463 Todwick Road then Monks Bridge Road for 2 miles. At petrol station roundabout, take third exit signposted Dinnington and travel half-a-mile, then take first left at Morrell Tyres. Cross mini-roundabout at The Squirrel pub and travel on Laughton Road for 300 yards. Ground is on the left.



Public Transport & Walking





2 minutes →



→ **7**

6 minutes

Train to **Rotherham Central Railway Station** then a short walk to Rotherham (Bus Station) and take the **Stagecoach East Midland buses 19/19A/19B** bus to Dinnington (Laughton Road at Doe Quarry Lane); four times per hour, takes 32 mins. Then continue up Laughton Road and ground is on left after a ¼mile.



Admission Price

£4 adults, £2 children and OAPs

Dearne & District AFC

Ground - Kingsmark Park Kingsmark Way Goldthorpe S63 9BF

Telephone: 07590 213196

Founded- 1982





Take the M1 (A1) to junction 37 from the North take the third exit and from the south take the first exit at the roundabout ono the A635 and go through Leech and then take a left for the town centre and at the playground take a left into Kingsmark Way and the ground is on the left.

Public Transport & Walking





 \rightarrow 16 mins

Train to Goldthorpe Railway Station and then walk up to the Barnsley Road and turn left and walk straight down till you get to Summervale Park there turn right into Kingsmark Way and the ground is on the left at the bottom of the playground.

Admission Price

£4 adults,

£2 children and OAPs

Glapwell

Ground - Hall Corner Bolsover Road Glapwell S44 5PZ

Telephone: 01623 812799 or 07960 955608

Founded - 1989

Capacity – 1,250 (150 Seated)





Take the M1 to junction and from the south take the fifth exit and from the North take the second exit at the roundabout onto the A617 and in Glapwell just after the Vault pub take a left spur and then at the end take a left into Bolsover Road and the ground is on the right after 50 yards

Public Transport & Walking











6 mins

Train to Chesterfield Railway Station then take the Stagecoach South Yorkshire 54A bus from outside the station to Penemore Lane and take the Trent Barton Pronto to outside the Young Vanish on the Hill in Glapwell from there take a left and then left again into Bolsover Road the ground is on the right after about 150 yards just before the tea rooms.

Admission Price

£4 adults,

£2 children and OAPs

Harworth Colliery

Ground - Recreation Ground, Scrooby Road Bircotes Doncaster DN11 8AD

Telephone: 01302 752805

Founded: 1930 (Harworth Colliery Institute FC)

Capacity: 2,000 (75 Seated)





Take the A631 to Harworth and from the east take a left and from the west take a right for the village into Bawtry Road and take the third left into East Street and at the mini roundabout take the first exit onto Scrobby Road and when you get to Simpson Park take a right and they is ample car parking with the ground on the left.

Public Transport & Walking








21, 25, 29 →



4 minutes

Train to **Doncaster Railway Station** then walk a few minutes to Doncaster Interchange on Trafford Way and take the **Stagecoach East Midlands 21 & 25 bus** to the War Memorial in Harworth then take a right at the roundabout then left at the next roundabout and the ground is about 100 yards on the left or the **Stagecoach Midlands 29 bus** to Waterslack Road and Scrobby Road within four minutes of the ground.



Admission Price

£4 adults,

£2 children and OAPs

Hatfield Town

Ground - Welfare Ground Broadway Dunscroft, Hatfield DN7 4HD

Telephone: 07802 684681

Founded: 1920 (Hatfield Main FC)



Take the A18 to Hatfield and at the Hong Kong Cantonese Restaurant take away take a left or right from east and west into Broadway and the ground is on the right park on Broadway and take the lane to the ground.



Public Transport & Walking













4 minutes

Train to **Doncaster Railway Station** then walk a few minutes to Doncaster Interchange on Trafford Way and take the **First in South Yorkshire 87 A bus** to Broadway and St Lawrence Road and then walk back cross the road and turn left and walk up the lane to the ground which they share with Sutton Rovers FC.

Admission Price

£4 adults.

£2 children and OAPs

Kiverton Miners Welfare

Ground - Stone Close Kiveton Park Sheffield S26 6SQ

Telephone: 07879 066011

Founded - 2020

Driving to the Ground



Take junction 31 M1 at the roundabout take the first exit from the north and third from the south onto the A57 and at the Red Lion roundabout take the fourth exit onto Kiverton Lane

and at the t junction take a right onto Station Road and then take the first left into Stoney Park Drive and at Stone Close take a left and the ground is at the bottom of the road.



Public Transport & Walking





8 mins

Train to **Kiverton Bridge Railway Station** and at the top of the station lane turn right down Station Road and just past Gossop studios take a right down the lane to the new houses to Stoney close Drive take left at the bottom and then a right into Stone close with the ground at the bottom of close.

Admission Price

£4 adults,

£2 children and OAPs

Retford United

Ground - Cannon Park Leverton Road Retford DN22 0DR

Telephone – 07890 046232

Founded – 1987

Ground Capacity – 2,000 (300 Seated)

Nickname - Badgers

Driving to the Ground



Take the A638 to the Black boy pub in Retford then take a right then first left at the chippy onto Spital Hill this soon becomes Leverton Road and as you go out of the village the ground is on the right with a small car park



Public Transport & Walking





35 mins

Train to **Retford Railway Station** from there walk to the top of Station Road and then take a right at the Squash club into Albert Road and then at the end walk straight on into Arlington Way and at the church cross the road and turn right into Grove Road and at the Packet Inn turn left into Ragland Road and then walk down the river path to the next bridge come up onto Leverton Road and turn right and walk up to the ground.

It is worth taking a pint in the packet inn as it's a 35 minutes' walk

Admission Price

£4 adults,

£2 children and OAPs

SJR Worksop

Ground – Rockware Sports Ground, Sandy Lane Worksop S80 3ET

Telephone - 07736 048310

Founded - 1984

Driving to the Ground



North

Exit the M1 (North) at junction 31 and At the roundabout, take the 1st exit onto Worksop Rd/ A57 follow A57 towards Worksop through two roundabouts. Then at the third roundabout left

into Sandy Lane Industrial Estate with the ground is three quarters of a mile along this road on left hand side just before Worksop Town Ground.

South

Exit the M1 at junction 31 take third exit at the roundabout and at the next take the first exit onto the A619 after at the T Junction after Darfoulds take a left then take the first exit at the next roundabout onto the A57, at the next roundabout take the second exit into Sandy Lane the ground is on the right after about 800 yards after Worksop Town



Public Transport & Walking





18 mins

Train to **Worksop Railway Station** come out at the Mallard Inn. Turn right walk across the car park down a flight of steps then turn right into Clarence Road. Follow it round till the end and you will have Lidel in front of you turn right. Walk up the road past the Grafton. When you get to the lights just before B&Q turn left and walk down Babbage Way the ground is on the right just after a slight bend on the road.

Admission Price

£4 adults,

£2 children and OAPs

Yorkshire Main

Ground - Rack-King Yorkshire Arena, Yorkshire Main Miners Welfare, Edlington Lane Doncaster DN12 1DA

Telephone - 07793 743057

Founded- 1920 (Edlington Welfare FC)

Driving to the Ground



Take the first exit from the south and third exit at the roundabout at junction 36 M1 and take the A630 and at the lights beside the Lotus gardens restaurant take a left into Edlington Lane and take the first left after the fire Station and park at the Welly Pub and then cross the cricket ground and the ground is in front of you.



Public Transport & Walking









6 minutes

Train to Doncaster Railway Station then turn right out of the main entrance and walk down to West Street there do a left and then cross the road and turn right and walk past the Newark Ale Inn and follow the road right and at the lights at the Horse and Jockey takea left and cross the road and turn right and walk up to the bus stop and take the **First bus in Yorkshire 15 bus** and take it to the Warmsworth Halt on Edlington Road and walk down three minutes and turn left and have a pint at the Welly Pub and then cross the cricket ground and the ground is in front of you.

Admission Price

£4 adults,

£2 children and OAPs

Black Dragon Division South

The is a feeder league to either Northern Counties East League Division One or United Counties Football League Division One with the top five able to apply for promotion if the meet the ground standard and wish to be promoted.

Arnold Town

Ground - Eagle Valley Park, Oxton Road Arnold NG5 8PS

Telephone: 07805 860776

Founded: 1989 (Merger of Arnold FC 1959 and Arnold Kingswell 1962)

Capacity: 2,000 (100 Seated)



Driving to the Ground



Take the M1 to Junction 36 and from the North first exit and third exit from the South at the roundabout and straight on at the next two roundabouts onto Mansfield Road and at the third take the second exit onto Derby Road and at the next roundabout straight on the first exit at the next roundabout and then straight on at the next roundabout onto main road.

At the lights at the t Junction turn right onto the A60 and at the next set of light turn left into Burnstump and at the end take a right into Ollerton Road then take a left for Southwell and Oxton and the ground is on the right with a small car park and the ground is in front of you with other pitches surrounding it.

Public Transport & Walking



Train to **Nottingham Railway Station** then walk over to the tram stop and take the **Tram 5** for Hucknall and alight at Trent University and take a right and walk to the bottom of Shakespeare Street then at the bottom take a left into Mansfield Road cross the road and when you get to the Rose pub take a right and walk up to Victoria Bus Station from there take the **Stagecoach East Midlands Sherwood Arrow bus** for Ollerton and get of at Oxton Road cross the road and take a right into Oxton the entrance to the ground is on the right walk through the car park to the ground.

Admission Price

£4 adults, £2 children and OAPs

Ashland Rovers

Ground - Kingsway Park Hodgkinson Road Kirkby in Ashfield NG17 7DJ

Telephone: 07876 190546

Founded- 2002 (Sutton Trinity AFC)



Driving to the Ground



Take the A60 to Ravenshead and at the larch Farm Crossroads from the North take a right and from the south take a left into Kirby Road and in Kirkby in Ashfield take a left for Brownsea Centre and the ground is on the right at the bottom of the road

Public Transport & Walking





12 minutes

Train to **Kirkby in Ashby Railway Station** and then at the end of the Station Way take a left and walk down Urban Raoda nd then cross the road and takea right for the Lesuire Centre and the ground is on the right at the bottom of the road

Admission Price

£4 adults,

£2 children and OAPs

Clay Cross Town

Ground - Mill Lane, 1 Valley Road, Holmgate, Clay Cross S45 9QF

Telephone: 07542 715705 or 07980 354522

Founded – 1990 (Parkhouse FC)





Take the M1 junction 29 and from the north take the fourth exit and from the south take the first exit at the roundabout onto the A6175 and go straight on at the next two roundabouts at the T Junction take a right and then first left go past the library and the ground is on the right at the end of the village with a small car park.

Public Transport & Walking





2 minutes -





51 .



4 minutes

Train to **Chesterfield Railway Station** then turn right out of the main entrance and take the Stagecoach in Yorkshire 54 bus to Stance 3 and walk over to Stance 1 and take the Stagecoach in Yorkshire 51 to Meadow Road and then take a left and then a right into Mill Lane the ground is on the right.

Admission Price

£4 adults,

£2 children and OAPs

Cromforth and Wiksworth Town

Ground - Cromford Meadows Mill Road Cromford DE4 3RQ

Telephone: 07532 178688

Founded – 2019 (merger of Cromforth FC 1945 and Wiksworth FC 1946)



Driving to the Ground



Take the A6 to Cromforth and at the Tor café from the north take a left and from the south take a right into the Mill Road and at St Mary Church take a right down to rugby club their pitch is on the left before the rugby pitch.

Public Transport & Walking





7 minutes

Train to **Cromforth Railway Station** and at the end of the Station walk turn right and walk down to St Mary Church and then take a right and walk down to rugby club their pitch is on the left before the rugby pitch.

Admission Price

£4 adults,

£2 children and OAPs

Derby SB

Ground - The Pavilion, Rolls Royce Moor Lane Allenton Derby DE24 9HY

Telephone: 07734 464050

Founded- 2010





Take the A38 to Bamble Brook roundabout from the north take the first exit and from the south take the second exit onto the Kingsway and go straight on and the next three roundabouts past Peartree Railway Station and then take a right at the light for the Moorways Centre into Moor Lane and go past the centre and the entrance to the ground is on the right as past of the Derby Leisure Event Centre park the car and turn right and the football ground is in front of you.

Public Transport & Walking





0 mine

Train to **Peartree Railway Station** then turn left out the station and cross the road and when you reach Omaston Park on Omastton Park Road turn right walk through the park to Moor Lane then turn right and then right and walk up to park which should be in front beside the rugby ground.

Admission Price

£4 adults,

£2 children and OAPs

Graham Street Prims

Ground - The Fred Harding Ground, Borrowash Road, Spondon DE21 7PH

Telephone: 01332 332092

Founded: 1904

Capacity: 1,500 (100 Seated)
Team Nickname: The Miners



Driving to the Ground



Take the A52 to Spondon roundabout and from the west take the fourth exit and from the east take the first onto the A6005 and go straight on through the roundabout and take the first left after the MG garage into Borrwash Road and the entrance to the ground is on the right after 100 yards and the ground is on the left.

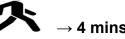
Public Transport/Walking







Indigo



Train to **Derby Railway Station** then walk to Stop 1 and take the **Arriva in Midlands 1** to Derby Bus Station and then take the **Trent Barton Bus Indigo** from Stance 9 going to Nottingham, get off at White House Nusery on Nottingham Road walk back turn right and then first right and the ground is on the left.

Admission

Adults £5 Concessions/ U16 £2.50

Holbrook St. Michaels

Ground – Holbrook Park Makeney Road Holbrook DE56 OTF

Telephone: 01773 744770

Founded: 1910 (Reformed 1932)





Take the A38 to Little Eaton and join the Derby Road then take a right at Manx Engines then right into Port Way and at St Michaels Church take a right but its best to leave the car at St Michaels as the road is very narrow.



Public Transport & Walking















Train to **Derby Railway Station** then walk to Stop 1 and take the **Arriva in Midlands C1** to Derby Bus Station and then take the **Trent Barton Bus 6.4 Sixes** from Stance 9 going to Church Lane on Chesterfield Road walk back turn left up to the Market Place and take the **Notts +Derby 71 bus** to St Michael Close then walk down to Port lane and then take a slight left and walk down to St Michaels Church there take a right and the ground is on the right

Admission Price

£4 adults, £2 children and OAPs

Linby Colliery Welfare


Ground - Church Lane Linby NG15 8AB

Telephone 07932 591068

Founded: 1903 (Reformed 1946)



Take the M27 to Junction 27 and from the south take the third exit and from the north take the first exit onto the A608 and go straight on at the next two roundabouts and at the third



take the second exit onto Derby Road and then take the second exit then the first exit at the next two roundabouts and at the next roundabout take the second exit onto Waterloo Road and take the second left into Church Lane and the ground is on the left.







Train to **Hucknall Railway Station or** train to Nottingham and then take tram to **Hucknall Tram Stop** walk up to the Main Road and turn left and walk down to the bus Stop and take the **Stagecoach East Midlands 141 bus** to the Horse and Groom on Main Street in Linby then walk back and take a right into Church Lane and the ground is 100 yards on the right

Admission Price

£4 adults,

£2 children and OAPs

Mansfield Hosiery Mills

Ground - Mansfield Hosiery Mills Sports and Social Club, The Fieldings, Sutton in Ashfield NG17 2TF

Telephone: 07961 342832

Founded: 1900



Driving to the Ground



Take the A38 to Fire Station Crossroads and from the east take a left and from right take left into Sutton Road go straight at one roundabout and then take the first exit into Spring Road and just after the Staff of Life pub take a left into Church Street and at the end take a left and then follow the road right into Huthwaite Road and continue to Ashland Road West then take a left into the Fieldings and at the play park take a left just before the new houses for the ground which is on the right

Public Transport & Walking





3 minutes –







 $I \rightarrow$



4 minutes

Train to **Kirkby in Ashfield Railway Station** walk up onto Victoria Road cross the road and take the **Trent Barton Threes B bus** and take it to Sutton in Ashfield Bus Station and then take the **Stagecoach East Midlands 1 bus** to George Street on Huthwaite Road walk back and take the second right into the Fieldings and passing the cricket ground take a left before the new houses and the ground is on the right.

Admission Price

£4 adults, £2 children and OAPs

Mickleover Royal British Legion

Ground - Ypres Lodge 30 Poppyfields Drive Mickleover DE3 9GQ

Telephone: 07780 438788

Founded: 1945





Take the Kingsway from the south and the Queensway from the North (A38) and at the Marketston Island roundabout from the North take the third exit and from the south take the first exit and at the lights on the A52 take a left for Radbourne and at the roundabout take the first exit onto Station Road and past Mickleover sports Ground then take the fifth left onto Western Road then first left into Popyfields and the ground is at the back of the British Legion building

Public Transport/Walking









→ 2 mins

Train to **Derby Railway Station** then walk to Stop 1 and take the **Arriva in Midlands C1** to Derby Bus Station and then take the **Trent Barton Bus Micklover** from Stance and alight at Western Road then take the fourth on the right into Poppyfields and the ground is at the back of the British Legion building

Admission Price

£4 adults, £2 children and OAPs

Nottingham FC

Ground - Melbourne Park Melbourne Road Aspley Nottingham NG8 5HL

Telephone: 07791 765548



Driving to the Ground



Take the M1 to junction 26 from the south take the third exit and from north the first exit onto the A610 and go straight on the next two roundabouts and at Barnardo's crossroads take a right into Melbourne Road and second left and then walk up to the ground it's on the right.

Public Transport & Walking





2 minutes –







14

minutas

Train to Nottingham Railway Station then walk out and take the tram going to either Phoenix Park or Hucknall and alight at Wilkinson Street and walk up and take the second left into Whitmoor Road and then take a left into Western Road and walk down to the lights and cros the road turn right and walk into Western Boulevard and then take the first right into Newlyn Drive and follow it left and then first right and use the path to Melbourne Park and the ground is on the left.

Admission Price

£4 adults.

£2 children and OAPs

Pinxton

Ground - The Welfare Ground Wharf Road Pinxton NG16 6LG

Telephone: 01773 810650 or 07718 219801

Founded: 1994



Driving to the Ground



Take M1 to Junction 28 then take the second exit from the south or fourth exit from the north then take the first left into Alferton Road and at the lights having crossed the A38 take a right for the Village Hall into Victoria Road, then turn right at the Blue Pearl into Church Street West, then second left into Hawthorn Road and third left into Elm Close and the ground is at the end in front of you just park at the Social Club.

Public Transport & Walking









10 minutes

Train to Alfreton Railway Station walk up to Stance 5 and take the Trent Barton 9.3 for Mansfield bus station and get off at Victoria Road just past the Blue Pearl then walk back and at the Blue Pearl turn left into Church Street West, then second left into Hawthorn Road and third left into Elm Close and the ground is at the end in front of you just can have a drink at the Social Club on the left.

Admission Price

£4 adults, £2 children and OAPs

South Normanton Athletic

Ground: Lees Lane, South Normanton, DE55 2AD

Telephone: 01509 650992


Founded: 1926

Capacity: 1,500 (100 Seated)
Team Nickname: Shiners
Ground Opened: 1926

Driving to the ground



Take the M1 to Junction 28 and at the roundabout from the North take the fourth exit and from the south take the second exit onto Mansfield Road then at the roundabout take the second exit and take a left just past the Clock pub into Lees Lane which takes you up to the car park with the ground in front of you.



Public Transport & Walking









6 mins

Train to **Alfreton Railway Station** go out of the station onto the Mansfield Road and take the **Trent Barton 9.1 bus** to Market Street to just before the Corn Inn and then turn left into Lees Lane and the ground is on the right at the end of the lane.



Admission

Adults £4 Concessions/ U16 £2

Teversal

Ground - Teversal Grange Sports Centre, Carnarvon Street, Teversal, NG17 3HJ

Telephone: (07711) 358060.

Founded: 1918 (Teversal Miners Welfare FC)

Ground Capacity: 2,000 (150 Seated)

Nickname: The Tevie Boys



Driving Directions



From North:

Travel on the M1 to junction 29 take the A6175 to Heath and Holmewood. Travel through Holmewood, and at the roundabout take the B6039 to Hardstaff and Tibshelf. At the T-junction in Tibshelf (pub on your left) turn left onto B6014 travelling over the motorway into Teversal. Follow the road round passing the Carnarvon Arms pub and under a bridge, take 2nd left onto Coppywood Close, and travel to the top and following the road round with the ground at the top.

From South:



From the M1 junction 28, take the A38 to Mansfield. Travel through a number of sets of traffic lights and after passing the Kings Mill Reservoir you will come to a major junction (King & Miller Pub and McDonalds on your left). Travel straight on taking the A6075 towards Mansfield Woodhouse, at the next set of traffic lights turn left onto the B6014 to Stanton Hill. You will come to a roundabout with a Co-op on your left, continue on the B6014 towards Tibshelf. Take the second right onto Coppywood Close, travel to the top and following the road round with the ground at the top.







Train to **Mansfield Railway Station** then take the **Trent Barton Bus 241** from Mansfield (Bus Station) to Teversal (Fackley Road at Carnarvon Street); this is an hourly service, and then up Carnarvon Street and ground is at end about 400 yards.

Admission Price

Adult: £5.00.

Concessions and Under 16s: £2.00

Wirksworth Ivanhoe

Ground - Wirksworth Recreation Ground Millers Green Wirksworth DE4 4AS

Telephone: 07809 464958



Driving to the Ground

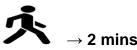


Take the A38 to Ripley and at the roundabout from the South take the first exit and third exit from the north onto the A610 till Ambergate Railway Station T Junction then take a right onto the A6 and after crossing Derwent Water take a left for Buxton B5035 and follow it to Wikesworth in the town then at the T Junction turn left into St John and go through one roundabout and at the cricket ground take a right into Millers green park beside the bowling club and walk over to the ground which is on the right.









Train to **Derby Railway Station** then walk to Stop 1 and take the **Arriva in Midlands C1** to Derby Bus Station and then take the **Trent Barton Bus 6.1 bus** from Stance 2 and alight at Oat Green then walk back and take a right into Millers Green and the ground is on the right.

Admission Price

£4 adults, £2 children and OAPs

Plus Mikleover Reserves